Western Kentucky University TopSCHOLAR®

Butler County

Industrial Reports for Kentucky Counties

1971

Industrial Resources: Butler County - Morgantown

Kentucky Library Research Collections Western Kentucky University, spcol@wku.edu

Follow this and additional works at: https://digitalcommons.wku.edu/butler_cty

Part of the <u>Business Administration</u>, <u>Management</u>, and <u>Operations Commons</u>, <u>Growth and Development Commons</u>, and the <u>Infrastructure Commons</u>

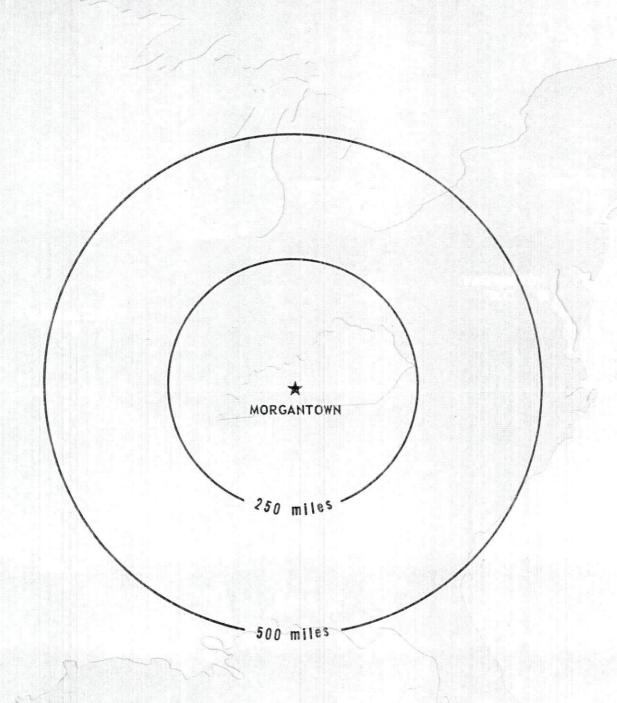
Recommended Citation

Kentucky Library Research Collections, "Industrial Resources: Butler County - Morgantown" (1971). *Butler County*. Paper 10. https://digitalcommons.wku.edu/butler_cty/10

This Report is brought to you for free and open access by TopSCHOLAR $^{\circ}$. It has been accepted for inclusion in Butler County by an authorized administrator of TopSCHOLAR $^{\circ}$. For more information, please contact topscholar@wku.edu.

INDUSTRIAL RESOURCES

MORGANTOWN, KENTUCKY



MORGANTOWN INDUSTRIAL SITES

1971

MORGANTOWN INDUSTRIAL SITES

1971

For more information about the following sites, contact Mayor S. Lake Saling, Morgantown, Kentucky; or the Kentucky Department of Commerce, Washington and Wapping Streets, Frankfort, Kentucky.

SITE # 1: ACREAGE: 26.5 acres

LOCATION: Western edge of city limits

ZONING: None

HIGHWAY ACCESS: Kentucky Route 70, along southeast border. Dirt road forms northern

boundary

RAILROADS: Not rail served

WATER: Morgantown Water and Sewerage Company

SIZE LINE: 12-inch

GAS: Morgantown Gas System

SIZE MAIN: 2-inch

ELECTRICITY: Warren County RECC

SEWERAGE: Morgantown Water and Sewerage

Company

OPTIONED BY: Morgantown Industrial Foundation

SITE # 2: ACREAGE: 12 acres

LOCATION: Southwest of Morgantown

ZONING: None

HIGHWAY ACCESS: Kentucky Route 70, 1,200 feet

from southeast boundary RAILROADS: Not rail served

WATER: Morgantown Water and Sewerage Company

SIZE LINE: 12-inch

GAS: Morgantown Gas System

SIZE MAIN: 2-inch

ELECTRICITY: Warren County RECC

SEWERAGE: Morgantown Water and Sewerage

Conipany

OPTIONED BY: Morgantown Industrial Foundation

SITE # 3: ACREAGE: 40 acres

LOCATION: Southwest of Morgantown

ZONING: None

HIGHWAY ACCESS: Kentucky Route 70, 200 feet from

western boundary; access road forms northern

boundary

RAILROADS: Not rail served

WATER: Morgantown Water and Sewerage Company

SIZE LINE: 12-inch

GAS: Morgantown Gas System

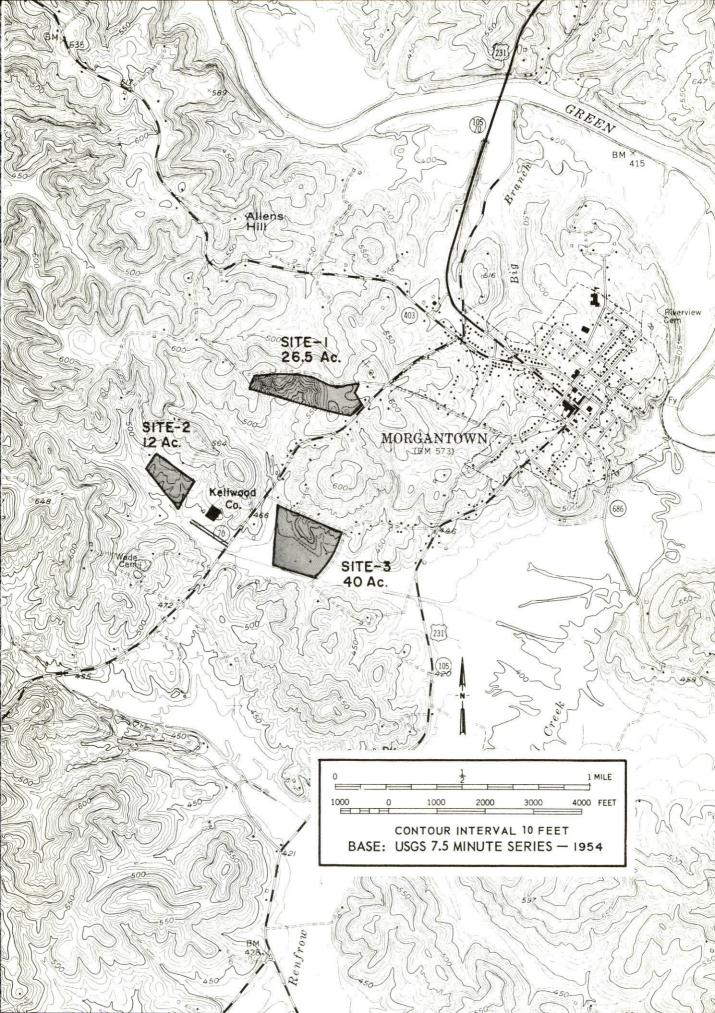
SIZE MAIN: 2-inch

ELECTRICITY: Warren County RECC

SEWERAGE: Morgantown Water and Sewerage

Company

OWNERSHIP: Private



INDUSTRIAL RESOURCES MORGANTOWN, KENTUCKY

Prepared by

The Kentucky Department of Commerce

in cooperation with

The City of Morgantown

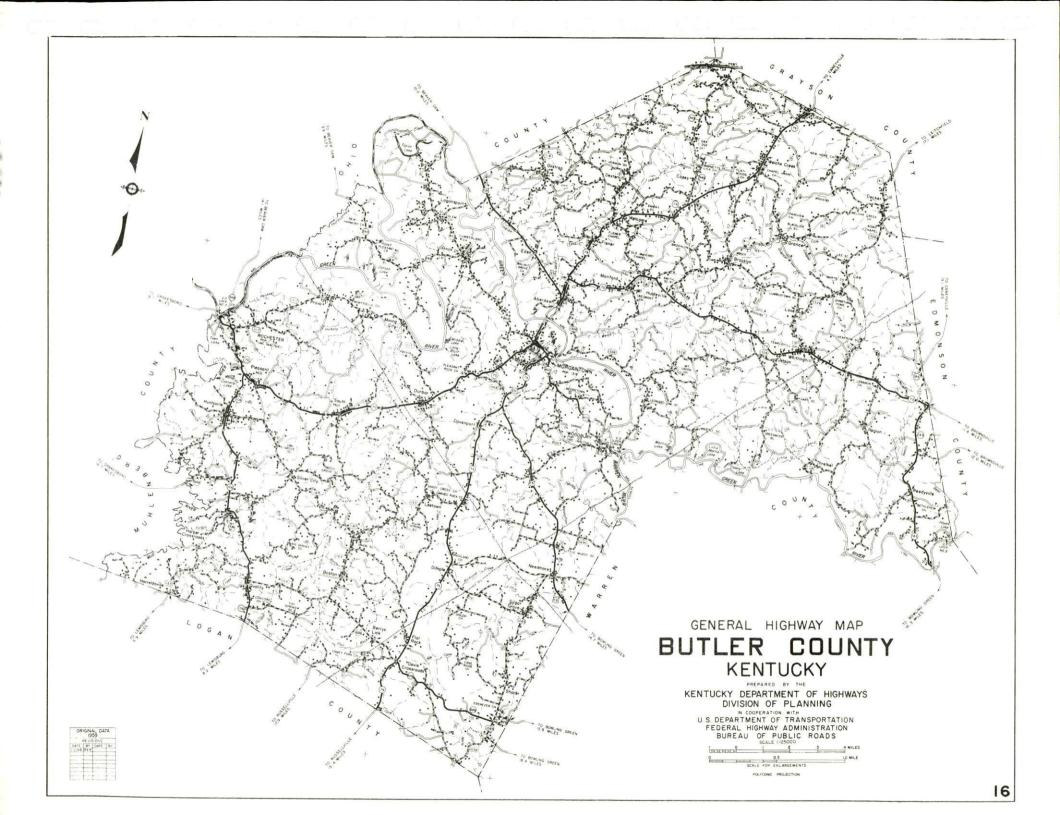
1971

This copy has been prepared by the Kentucky Department of Commerce, Division of Research and Planning, and the cost of printing paid from state funds.

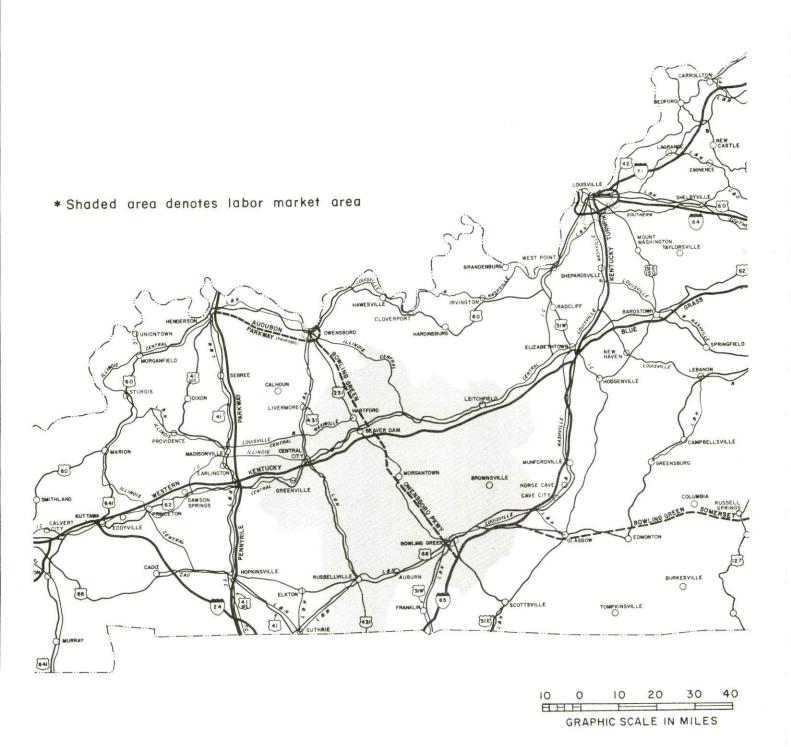
TABLE OF CONTENTS

<u>Chapter</u>	Page
INDUSTRIAL SITES	i
MORGANTOWN, KENTUCKY - A RESOURCE PROFILE	1
THE LABOR MARKET	4
Population Trends	4 4 4
Products and Employment	5 5 6 6 6
EDUCATION	7
Public Schools	7 7 8
TRANSPORTATION	9
Rail	9 9 10 10
POWER AND FUEL	11
Electricity	
WATER AND SEWERAGE	12
Water	

Chapter	Page
LOCAL GOVERNMENT	. 13
City	. 13
Assessed Valuation, 1970	. 13 . 14 . 14 . 14
Fire	. 14 . 14 . 14
HEALTH	. 15
OTHER LOCAL FACILITIES	
Communications	. 16 . 16 . 17
RECREATION	. 18
Local	
AGRICULTURE - NATURAL RESOURCES - CLIMATE	. 19
Agriculture	. 19
HISTORY	. 2.0



MORGANTOWN LABOR MARKET AREA



MORGANTOWN, KENTUCKY - A RESOURCE PROFILE

Location

Morgantown, the county seat of Butler County, is situated in west central Kentucky. Close proximity to Bowling Green provides the residents the advantages of a metropolitan area. Morgantown is 108 miles southwest of Louisville, Kentucky, and 109 miles north of Nashville, Tennessee.

The population of Morgantown in 1970 was 1,394. Butler County had a population of 9,723.

The Economic Framework

Total employment in 1969 averaged 2,700 jobs with manufacturing providing 700 of these jobs. This represents an increase of 228 percent in manufacturing employment since 1960. The major industrial product of the county is apparel.

Per capita income in Butler County in 1969 was \$1,580. This figure is substantially below the Kentucky average indicating an area of potential economic growth.

Morgantown is the center of a labor market area which includes Butler County and its six surrounding counties. Area employment totals 54,800. Manufacturing furnishes over 12,700 of these jobs. Industrial employment is heaviest in the apparel, and machinery and metal products industries.

Despite important industrial gains in recent years, the area still has a deficit of 2,426 manufacturing jobs when measured against the national industrial employment-population ratio. This indicates an area where the potential for additional manufacturing production is excellent.

Resources for Growth

- 1. There is a current estimated labor supply of 6, 370 men and 4,650 women available for industrial jobs in the labor market area. In addition, 9,550 young men and 9,100 young women will become 18 years of age by 1977, and potentially available for industrial jobs.
- 2. Transportation The Illinois Central Railroad provides services in Beaver Dam, 18 miles northwest of Morgantown. Western Kentucky Parkway bisects the northern tip of Butler County. Interchanges are located

15 and 18 miles from Morgantown. The Owensboro-Bowling Green Parkway, now under construction, will provide Morgantown with two interchanges, connecting the city with the state's excellent network of highways. Commercial air service is available at Bowling Green, 26 miles south of Morgantown.

- 3. Electric power is available in large quantity from the Warren County RECC, with TVA serving as the source of supply. The Morgantown Gas System provides natural gas service. The local water supply from the Green River is more than adequate for continued growth.
- 4. Industrial sites Morgantown has several sites available for industrial use. All are within close proximity to a good highway system.
- 5. With Western Kentucky University only 26 miles away in Bowling Green, educational opportunities are excellent. Vocational education is provided by the Bowling Green Area Vocational School at Bowling Green.

Community Programs for Improvement

Coleman-Saling Manufacturing Company is constructing a 4,000 square foot addition to its factory.

A local laundromat is adding approximately 1,000 square feet of space to accommodate new equipment. The addition will nearly double the size of the building.

A new building, which will house a beauty salon, is now under construction.

A 1,000 square foot addition to a funeral home will allow space for an additional chapel, increase the size of the lounge, and provide new office space. The entire building is being redecorated.

A new skating rink is to be constructed. The building will be of concrete construction with a brick front.

Morgantown is also in the planning stage of several new projects. A new shopping complex for the center of town is now being planned and a model of the project is on display. The tentative design for the center includes a 15-foot walkway through the center with stores opening onto it. This complex is tentatively scheduled for completion by Spring of 1972.

A new county courthouse is also being planned for Morgantown. This \$500,000 structure will house both city and county offices.

A new branch bank has been constructed. The 3,000 square foot building contains a lobby, offices, directors' room, and a bookkeeping room. The new branch bank will have two drive-in systems to serve the public. Parking space will be provided for approximately 20 automobiles.

The Butler County School System has completed a new elementary school and now plans to build a music and art building for the elementary and high schools. Completion is set for mid-1972. Plans also call for the construction of a new central administrative office building to be completed by the latter part of 1972.

Morgantown is also putting in a 40-unit public housing complex to complement the already completed 20-unit rent supplement apartment complex.

The city has recently blacktopped all streets.

Recreation, Entertainment and Livability

Morgantown is situated in an area which has easy access to diversified recreation.

Mammoth Cave National Park, 38 miles east of Morgantown, provides one of the world's largest and most remarkable networks of interrelated cavern corridors. Cave attractions include the Snowball Dining Room, Frozen Niagara, Crystal Lake, and Bottomless Pit. Other park attractions include a scenic boat trip on the Green River, nature trails, an amphitheatre, tent and trailer campsites, swimming, picnic areas and excellent fishing.

Park Mammoth Resort, the Diamond Caverns, Mammoth Onyx Cave, Crystal Onyx Cave, and Hundred Dome Cave are all within 40 miles of Morgantown.

Lake Malone State Park, an 826-acre lake surrounded by a 338-acre park, provides tent campsites, picnic area, playground, swimming, fishing, and boat rentals. The park is only 34 miles southwest of Morgantown.

Fifty-four miles south of Morgantown is Auburn, Kentucky. This town at one time was the home of a colony of Shakers. A museum in Auburn houses many artifacts, hand crafted and used by the Shakers.

Western Kentucky University, 26 miles south of Morgantown in Bowling Green, provides the area with intercollegiate sports and cultural events.

THE LABOR MARKET

POPULATION TRENDS $\frac{1}{}$

	I OI OII	TITOIT TITLE	120		
		Population		Percent	Change
Area	1970	1960	1950	1960-70	1950 - 60
Morgantown	1,394	1,318	850	5.8	55.1
Labor Market Area	160,471	145,408	156,182	10.4	- 6.9
Butler County	9,723	9,586	11,309	1.4	-15.2
Edmonson County	8,751	8,085	9,376	8.2	-13.7
Grayson County	16,445	15,834	17,063	3.9	- 7.2
Logan County	21,793	20,896	22,335	4.3	- 6.4
Muhlenberg County	27,537	27,791	32,501	- 0.9	-14.5
Ohio County	18,790	17,725	20,840	6.0	-14.5
Warren County	57,432	45,491	42,758	26.2	- 6.4

GENERAL EMPLOYMENT CHARACTERISTICS, 1969 2/

	Employment			
Major Employment Group	Butler County	Labor Market Are		
TOTAL	2,700	54,800		
Agricultural	800	8,700		
Nonagricultural	1,900	46,100		
Manufacturing	700	12,720		
Trade and Services	357	11,501		
Government	500	8,600		

MANUFACTURING EMPLOYMENT TRENDS BY INDUSTRY SEPTEMBER 1970 AND 1960 $\frac{3}{2}$

	В	utler	County	Lab	or Mark	et Area
Industry	1970	1960	% Change	1970	1960	% Change
TOTAL	856	261	227.9	12,819	5,158	148.5
Food & kindred products	0	0		889	736	20.9
Tobacco	0	0		135	154	- 12.3
Apparel, textiles, leather	760	253	200.4	4,844	1,880	157.7
Lumber & furniture	77	8	862.5	1,361	831	63.8
Printing, publishing, pape	er 2	0	DEC - 600	243	108	125.0
Chemicals, petroleum,						
coal, rubber	0	0		258	52	396.2
Stone, clay & glass	0	0		62	52	19.2
Primary metals	0	0		360	188	91.5
Machinery & metal						
products	17	0	an 60	4,529	1,148	294.5
Other	0	0		138	9	143,3

MORGANTOWN MANUFACTURING FIRMS, THEIR PRODUCTS AND EMPLOYMENT $\frac{4}{}$

		Er	nploy	ment
<u>Firm</u>	Product	Total	<u>Male</u>	Female
Green River Republican	Newspaper, job printing	2	0	2
Kane Manufacturing Co.	Men's and boys' jackets, sportswear, raincoats	323	25	2 98
Kellwood Company	All weather coats, rain- wear, women's,			
	children's outerwear	508	99	409
Morgantown Feed Mill	Feed	9	8	1
Rone & McGuyer, Inc.	Pallets, lumber	45	45	0
Coleman-Saling	Houseboats, modular			
Manufacturing Co., Inc.	homes	37	36	1

WAGE RATES FOR SELECTED OCCUPATIONS MORGANTOWN, KENTUCKY 5/

	V	Vages Per I	Hour
Classification	Starting	Maximum	Prevailing
Production Employees			
Assembler	\$1.80	\$2.40	\$2.10
Inspector	1.85	2.45	2.30
Welder, Arc or Acetylene (Class-A)	1.90	2.60	2.40
Service Employees			
Laborer	\$1.60	\$3.25	\$2.50
Truck Driver, Industrial (Class-A)	1.60	3.80	2.70
Office Employees			
Bookkeeper	\$1.60	\$2.25	\$2.00
Receptionist	1.60	2.00	1.85
Secretary	1.60	2.50	2.00
Typist	1.60	1.80	1.75

LABOR ORGANIZATIONS

There are no labor organizations representing the manufacturing workers in Morgantown.

CURRENT AND FUTURE LABOR SUPPLY - MORGANTOWN LABOR MARKET AREA

				Future La	bor Suppl	v by 1977
	Current L	abor Supp	ly, 1971 6/	(Becoming		
Area	Total	Male	Female	Total	Male	Female
Labor Market						
Area	11,028	6,372	4,656	18,661	9,553	9,108
Butler	1,290	809	481	1,184	605	579
Edmonson	1,105	877	228	1,132	604	528
Grayson	2,000	1,215	785	2,125	1,085	1,040
Logan	822	270	552	2,552	1,312	1,240
Muhlenberg	2,164	815	1,349	3,313	1,687	1,626
Ohio	2,122	1,197	925	2,273	1,153	1,120
Warren	1,525	1,189	336	6,082	3,107	2,975

TOTAL PERSONAL INCOME $\frac{8}{}$

Area	10.00	1969		1959	% Change
Butler County	\$	14,513,000	\$	6,391,000	+127.1
Labor Market Area		361,879,000		162, 156, 000	+123.2
Kentucky	9	,202,000,000	4,	655,000,000	+ 97.7

PER CAPITA PERSONAL INCOME 9/

Area	1969	1959	% Change
Butler County	\$1,580	\$ 684	+131.0
Labor Market Area	\$1,580 to 2,730	\$672 to 1,451	N. A.
Kentucky	2,847	1,552	+ 83.4

EDUCATION

Public Schools

	Butler County
Total Enrollment Elementary High School	2,300 1,700 600
Student-Teacher Ratio Elementary High School	26-1 27-1 22-1
State Rating of High School	Standard
Percent High School Graduates to College Current Expenditures Per Pupil Bonded Indebtedness, June 30, 1971	17.9 \$462.45 \$1,144,000

Vocational Schools

	Nearest Area School	Nearest Extension Center
	Bowling Green Area	Muhlenberg-Greenville
	Vocational School	
Location	Bowling Green	Greenville
Miles Distant	26	33
Curriculum	Dental Assistant	Welding
	Tool & Die Making	Electricity
	Nurses Aide	Drafting
	Practical Nursing	Carpentry
	Surgical Technician	Auto Mechanics
	Ward Clerk	Health Careers
	Distributive Education	
	Electronics (Technology)	
	Radio and TV Repair	
	Technical Drafting	
	Air Conditioning & Refrigera	ation
	Auto Body Repair	
	Auto Mechanics	
	Carpentry	
	Commercial Foods	
	Drafting	
	Electricity, Printing	
	Machine Shop, Welding	

Colleges and Universities

	Area - Within	60 Miles	Highest Degree
Name	Location	Enrollment	Conferred
Western Kentucky University Madisonville Community	Bowling Green	11,400	Masters
College	Madisonville	359	Associate
Brescia College	Owensboro	957	Baccalaureate
Kentucky Wesleyan College	Owensboro	839	Baccalaureate

TRANSPORTATION

Rail

Morgantown is not directly served by a railroad. The nearest rail service, provided by the Illinois Central Railroad, is at Beaver Dam, 18 miles from Morgantown. Services include freight, siding, and switching. Hartford, 22 miles from Morgantown, is served by the Louisville & Nashville Railroad. Services include freight, siding, switching, and REA Express.

RAILWAY TRANSIT	TIME FROM	BEAVER DAM	KENTUCKY	TO: $\frac{10}{}$
ICATT MAT TICATORI	TIME TIME	DEVA FIL DUM	, ILLIVIOUILI,	10. —

	No. of Days		No. of Days
City	CL	City	CL
Atlanta, Ga.	4	Los Angeles, Calif.	5
Birmingham, Ala.	3	Louisville, Ky.	2
Chicago, Ill.	2	Nashville, Tenn.	2
Cincinnati, Ohio	3	New Orleans, La.	3
Cleveland, Ohio	3	New York, N. Y.	4
Detroit, Mich.	4	Pittsburgh, Pa.	4
Knoxville, Tenn.	3	St. Louis, Mo.	2

Truck Service

Company	Home Office
Associated Transport, Inc. A. Ligon Truck Line, Inc.	New York, New York
(United Trucking)	Lebanon, Kentucky
Majors Transit, Inc.	Caneyville, Kentucky
McLean Trucking Company	Winston-Salem, North Carolina

HIGHWAY MILES AND TRUCK TRANSIT TIME IN DAYS FROM MORGANTOWN, KENTUCKY, TO SELECTED MARKET CENTERS

		Deli	very			Deliv	very
]	Highway	Tir	ne $\frac{11}{}$		Highway	y Tir	ne
City	Miles	LTL	TL	City	Miles	LTL	TL
Atlanta, Ga.	324	3-4	1 - 2	Los Angeles, Calif	2.215	9-11	4-5
Birmingham, Ala		3-4	1-2	Louisville, Ky.	108	1	1
Chicago, Ill.	409	3	1-2	Nashville, Tenn.	109	1	1
Cincinnati, Ohio	221	1-2	1	New Orleans, La.	602	3-4	2
Cleveland, Ohio	462	4	1 - 2	New York, N. Y.	877	4-6	3-4
Detroit, Mich.	483	3-4	1 - 2	Pittsburgh, Pa.	502	3	1-2
Knoxville, Tenn.	287	2	1	St. Louis, Mo.	372	3	1-2

Air

Nearest Commercial

Bowling Green-Warren County Municipal Airport

Location: Bowling Green, 26 miles from Morgantown

Runways: 2 paved

Length: 4,000 feet; 6,500 feet

Traffic

Control: Wind tee, Airport Advisory Service from BWG Radio

Lighting: Runways, obstructions, beacons, and wind tee until

midnight

Services: 80 and 100 octane, jet A-50, storage, minor A & E

repairs, FAA Flight Service Station, taxi and rental

service, restaurant, Wright Airlines

Bus

Fuqua Bus Lines

Rental Services

Nearest rental service - Bowling Green, 26 miles from Morgantown

POWER AND FUEL

Electricity

Company serving Morgantown and Butler County - Warren RECC Source of power - Tennessee Valley Authority Total generating capacity - 19,400,000 KW Industrial rates furnished by - Warren RECC, P. O. Box 1118, Bowling Green, Kentucky 42101

Natural Gas

Company serving Morgantown - Morgantown Gas System
Source of supply - Midwestern Gas Transmission
Size of transmission lines - 30-inch; Distribution lines - 2-inch
Btu content - 1,000
Specific gravity - .60
Distribution pressure - 25 psi

Rates:

First	1,000 cubic feet	\$2.00
Next	2,000 cubic feet	1.25 per 1,000 cubic feet
Next	2,000 cubic feet	1.20 per 1,000 cubic feet
Next	5,000 cubic feet	1.10 per 1,000 cubic feet
Next	10,000 cubic feet	1.05 per 1,000 cubic feet
Next	80,000 cubic feet	1.00 per 1,000 cubic feet
Next	100,000 cubic feet	.95 per 1,000 cubic feet
Over	200,000 cubic feet	.85 per 1,000 cubic feet

Rates subject to negotiation for larger users.

WATER AND SEWERAGE

Water

Company serving Morgantown - Morgantown Water and Sewerage Company Source - Green River

Treatment plant capacity - 432,000 gpd

Average daily consumption - 120,000 gallons

Peak daily consumption - 160,000 gallons

Type treatment - coagulation, chlorination, filtration, iron removal

Storage capacity - 418,000 gallons

Average pressure - 60 psi

Average temperature - 65° F.

Size mains - 2, 4, 6, 8, and 12 inches

MONTHLY WATER RATES FOR COMMERCIAL CONSUMERS

First	2,000 gallons	\$4.70 Minimum
Next	3,000 gallons	.15 per 100 gallons
Next	5,000 gallons	.125 per 100 gallons
Next	10,000 gallons	.085 per 100 gallons
All over	20,000 gallons	.065 per 100 gallons

Surface water sources - Green River

Average discharge - Green River at Lock 4 at Woodbury 7,635 cfs (32-year record, unadjusted, USGS)

Expected ground water yield - band running east-west through central and southern portion of county 5 to 50 and 50 to 200 gpm, respectively; northern portion and southern tip of county have yields of 5 gpm or less

Sewerage

Company serving Morgantown - Morgantown Water and Sewerage Company

Design capacity - 200,000 gpd

Average daily flow - 110,000 gallons

Treatment - primary

Type treatment - aeration, clarification

Treated effluent discharged into - Green River

Size of sanitary mains - 8, 10, and 12 inches

Rates - 60 percent of monthly water bill

LOCAL GOVERNMENT

City

Structure - Mayor - 4-year term; 6 councilmen - 2-year terms
Budget 1971-72 - General Fund - \$90,000
Fees and licenses - Occupational tax - 1 percent of gross salary;
occupational and professional license - \$25.50; unloading license - \$25.50

County

Structure - County Judge - 4-year term; 5 magistrates - 4-year terms Budget 1971-72 - General Fund \$56,697; Road Fund \$36,200

Assessed Value of Property, 1970

Classes of Property*	Morgantown	Butler County
Real Estate	\$6,323,505	\$31,142,319
Tangibles	1,682,668	8,772,023
Public Service		5,790,017 (1969)

Local General Property Tax Rates Per \$100 of Assessed Valuation, 1970 12/

Taxing Unit**	Morgantown	Butler County
State	\$.015	\$.015
County	.174	.174
School	. 366	. 366
City	. 212	
Total	\$.767	\$.555

Utilities Gross Receipts Tax for Schools

Butler County levies a 3 percent tax on utilities receipts for schools. This tax is paid by all consumers of utilities. Exempted are receipts from utilities services that are resold and the receipts from the sale of energy or energy producing fuels that exceed 3 percent of the cost of production in manufacturing, processing, mining or refining.

^{*}Property assessed at 100 percent of fair value.

^{**}Manufacturing machinery, raw materials inventories and goods in process inventories are not subject to local tax. State rate is only \$.15 per \$100.

Planning and Zoning

Agency - Morgantown Planning Commission
Plans completed - Base Map, Existing Land Use Map, Subdivision
Regulations, Zoning Ordinance, Neighborhood Analysis, Public
Improvements Program, Capital Improvements Budget, General Plan
Codes adopted - Building, Housing, Plumbing, Electric, Fire and Gas
Codes

Safety

Police	Morgantown	Butler County
Total staff Radio-patrol cars Other equipment	3 1	2 full-time, 2 part-time 2 Radio base at Morgantown
Fire		
American Insurance Association Fire Rating	7	
Volunteers	22	
Equipment:		
500 gpm pumpers	2	
utility truck	1 (used by	rescue squad)

Rescue Service

Butler County Rescue Squad

Number of volunteers - 15

Equipment - boat, dragging equipment, two-way radios, 2 light generators

Ambulance Service

Ambulance service available from funeral homes.

Sanitation

	Morgantown
Type service	private
Cost:	
residential	\$2 per week
business	\$4 per week
Collection frequency:	
residential	once weekly
business	twice weekly
Trash pickup	weekly
Disposal method	city dump
	14.

HEALTH

Hospitals

Nearest General Hospital	Location	Beds
Bowling-Green-Warren County Hospital	Bowling Green, 26 miles distant	275 hospital beds 23 extended care facility beds 24 bassinets

General hospital facilities and services - 5 operating rooms, 5 emergency rooms, 4-bed coronary care unit, physical therapy department, electrocardiograph, X-ray facilities, coffee shop for visitors

Medical staff - 62 doctors, 92 registered nurses, 145 aides, 29 licensed practical nurses, 238 other employees

Nursing Homes

	Number	Beds
Extended care homes	1	66

Public Health

Facility - Butler County Health Department

Staff - 2 nurses, sanitarian, 2 clerks, part-time health officer, part-time nutritionist

Budget 1970-71 - \$47,480

OTHER LOCAL FACILITIES

Communications

Telephone - South Central Bell Telephone Company Services - standard

Postal - U. S. Post Office Class - Second Mail received - 4 times daily Mail dispatched - 4 times daily

Newspapers - Green River Republican
Weekly and circulation - 2,800
Other papers received from - Louisville, Owensboro, and Bowling Green,
Kentucky

Radio -

Stations received from - Bowling Green, Central City, Owensboro, Russellville, and Louisville, Kentucky; Nashville, Tennessee

Television -

Reception from - Bowling Green, Louisville, and Paducah, Kentucky; Evansville, Indiana; Nashville, Tennessee Kentucky Educational Television - Bowling Green transmitter, Channel 53

Library Services

Public library - Butler County Public Library
Size collection - 16,758 volumes
Circulation, 1970-71 - 46,019
Services - Bookmobile, story hour, work with retarded, Day Care
Center, train five N.Y.C.(National Youth Council) children, community
room for non-denominational non-political functions, Butler County
Art Show

Religious Institutions

Number of churches - 7 Denominations - Baptist, Methodist, Catholic, Latter Day Saints, Presbyterian, Church of Christ, Holiness

Financial Institutions

Statement as of June 30, 1971
Bank
Assets Deposits

Morgantown Deposit Bank \$9,146,248 \$8,308,005

Clubs and Organizations

Business and Civic - Lions, Jaycees, Morgantown Business Association

Fraternal - Masons, Oddfellows

Women's - Lioness, Jaycettes, Eastern Star, Rebekah

Youth - Boy Scouts, Girl Scouts

RECREATION

Local

Public Recreation Facilities
Supervised program - yes
Playground - 1
Baseball diamond - 1
Football field - 1
Other - Youth center

Area (Within 40 miles)

Mammoth Cave National Park
Park Mammoth Resort
Diamond Caverns
Mammoth Cnyx Cave
Crystal Onyx Cave
Hundred Dome Cave
Lake Malone State Park

AGRICULTURE - NATURAL RESOURCES - CLIMATE

Agriculture	13/
Agriculture	

	Butler County	Labor Market Area
Total land area (acres)	283,520	2,204,800
Percent of area in farm land	53.2	64.8
Number of farms	2,616	11,300
Average size of farms (acres)	165.3	128.4
1964 value of all farm products	\$2,197,261	\$42,030,296
Value per farm	2,407	3,776
Total crop sales	934,318	18, 439, 195
Total livestock & livestock products	1,262,183	21,860,685
1968 agricultural production included:		
Burley tobacco (lbs.)	578,000	17,218,000
Corn (bu.)	479,000	6,916,000
Cattle and calves (number)	17,500	226,500
Hogs and pigs (number)	12,700	135,100
Milk production, 1967 (lbs.)	9,630,000	1,060,115,000

Natural Resources

Principal mineral resources Other mineral resources	Coal, limestone, petroleum Clay, clay shales, rock asphalt,
	sand
Acres of commercial forest land	134,900
Most abundant tree species	Red oak, white oak, hickory,
	sweetgum, ash, yellow poplar,
	beech

Climate

	Butler County
Temperature	
Annual mean (30-year record)	57.0 degrees
Average annual 1970	55.0 degrees
Record highest July, 1966 (10-year record)	104.0 degrees
Record lowest January, 1963 (10-year record)	- 18.0 degrees
Seasonal heating degree-days (30-year record)	4,435
Precipitation	
Mean annual total (30-year record)	41.45 inches
Mean annual snow and sleet (30-year record)	13.00 inches
Total precipitation 1969	45.93 inches
Mean number days precipitation (.01 inch or more)	
(30-year record)	114
Average number days thunderstorms (30-year record)	47
Prevailing winds (14-year record)	South-southwest

HISTORY

Butler County is located in the west central part of the state and covers 445 square miles of territory. Green River bisects the county, and along with Barren River forms a portion of the county's southern border. Green River is noted for its unusual depth. The land surface is hilly and its soil fairly productive. Nearly one-half of the county's area is forested, and there are large deposits of coal.

The first settlers in Butler County included Richard C. Dellium and James Forgy, who settled at Berry's Lick in 1794. Soon other settlers arrived, and as the settlement expanded to the Green River, Morgantown became the center of population growth. Green River was used to transport agricultural products and logs downstream to market and later to barge coal to the Ohio.

Butler became Kentucky's fifty-third county in 1810, its territory taken from Logan and Ohio Counties. It was named for General Richard Butler, a Revolutionary figure from Pennsylvania. Morgantown, the county seat, was incorporated in 1813 and soon became a center for timber harvesting activities and culture. In the 1870's a normal school and seminary for teacher training was established.

The year of its formation, 1810, Butler County had 2,181 inhabitants. The population reached an all-time high of 15,896 in 1900 but declined during the first half of this century. The total was 11,309 in 1950 and 9,586 in 1960 after which the decline reversed, leaving 9,723 in 1970.

Agriculture provided 800 of the county's 2,700 jobs in 1969, with burley tobacco, corn, cattle, milk and hogs the principal products. Manufacturing employment grew approximately 170 percent during the 1960's, reaching 700 in 1969. The greatest production is in the apparel industry. Largest of the county's firms are Kellwood Company, which makes rainwear, and Kane Manufacturing Company, making men's sportswear.

Among prominent citizens in Butler County's history was William S. Taylor, who was elected Governor of Kentucky in 1899.

SOURCES OF INFORMATION

- 1/ U. S. Department of Commerce, Bureau of the Census, Census of Population, 1950, 1960, 1970.
- 2/ Kentucky Department of Economic Security, Division of Research and Statistics.
- 3/ Kentucky Department of Economic Security, Number of Workers in Manufacturing Industries Covered by Kentucky Unemployment Insurance Law Classified by Industry and County, September 1960, September, 1970.
- 4/ Kentucky Department of Commerce, 1971 Kentucky Directory of Manufacturers.
- 5/ Kentucky Department of Economic Security, Division of Employment Service, Bowling Green Office.
- 6/ Kentucky Department of Economic Security, Kentucky Labor Supply Estimates by County, January 1971.
- 7/ Kentucky Department of Commerce, Future Labor Supply by 1977.
- 8/ University of Kentucky, Office of Development Services and Business Research, Total Personal Income for Kentucky.
- 9/ University of Kentucky, Office of Development Services and Business Research, Per Capita Income in Kentucky.
- 10/ Illinois Central Railroad, Louisville, Kentucky.
- 11/ McLean Trucking Company, Indianapolis, Indiana.
- 12/ Kentucky Department of Revenue, Kentucky Property Tax Rates, 1970.
- 13/ U. S. Department of Commerce, Bureau of the Census, Census of Agriculture, 1964. U. S. Department of Agriculture and Kentucky Department of Agriculture, Kentucky Agricultural Statistics, 1969.
- 14/ U. S. Department of Commerce, Environmental Science Services Administration, Climatological Data, 1970.
 - All other information was obtained from governmental offices, local businesses and organizations.