Western Kentucky University TopSCHOLAR®

Christian County

Industrial Reports for Kentucky Counties

1984

Industrial Resources: Christian County - Hopkinsville

Kentucky Library Research Collections Western Kentucky University, spcol@wku.edu

Follow this and additional works at: https://digitalcommons.wku.edu/christian_cty

Part of the <u>Business Administration</u>, <u>Management</u>, and <u>Operations Commons</u>, <u>Growth and Development Commons</u>, and the <u>Infrastructure Commons</u>

Recommended Citation

Kentucky Library Research Collections, "Industrial Resources: Christian County - Hopkinsville" (1984). *Christian County*. Paper 7. https://digitalcommons.wku.edu/christian_cty/7

This Report is brought to you for free and open access by TopSCHOLAR $^{\circ}$. It has been accepted for inclusion in Christian County by an authorized administrator of TopSCHOLAR $^{\circ}$. For more information, please contact topscholar@wku.edu.

Christian County

437

RESOURCES FOR ECONOMIC DEVELOPMENT

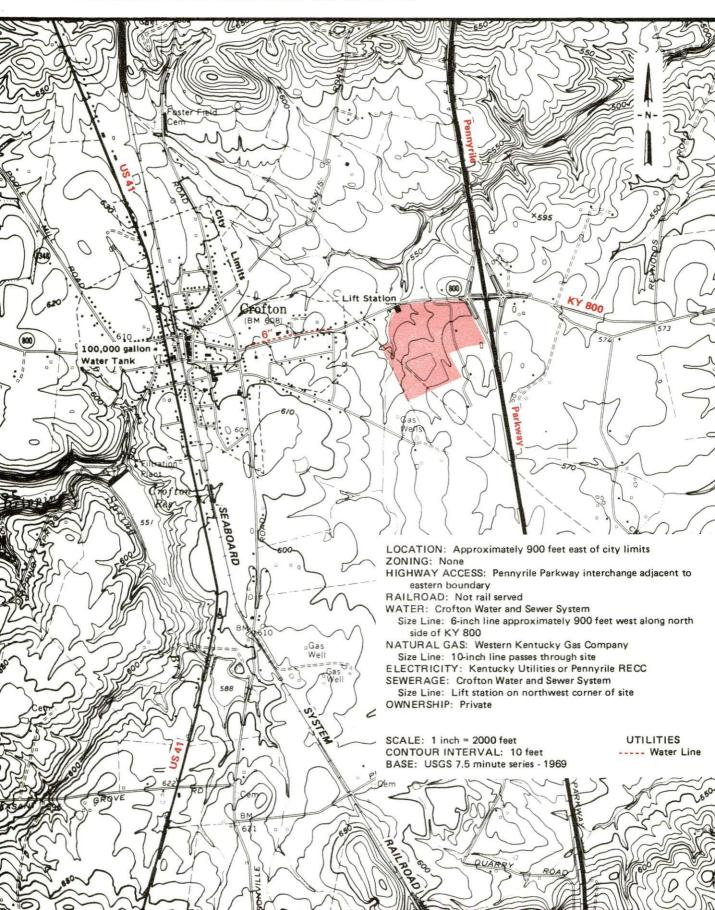
CROFTON

KENTUCKY

The Business Environment is Right

CROFTON, KENTUCKY --- Site 184 --- 52 Acres

For more information contact the Kentucky Department of Economic Development, Industrial Development & Marketing Division, Capital Plaza Tower, Frankfort, Kentucky 40601 (502-564-7140).



RESOURCES FOR ECONOMIC DEVELOPMENT CROFTON, KENTUCKY

Prepared by
The Kentucky Department of Economic Development
Division of Research and Planning
in cooperation with
The North Christian Industrial Foundation

Program manager - Pamela Riley; research - James Thompson; clerical - Bobbi Graves; graphics - Frank Ferrante, Tony Cecconi, Robert Owens; cartography - Site Evaluation Branch, Division of Industrial Development and Marketing. Cost of printing paid from state funds.

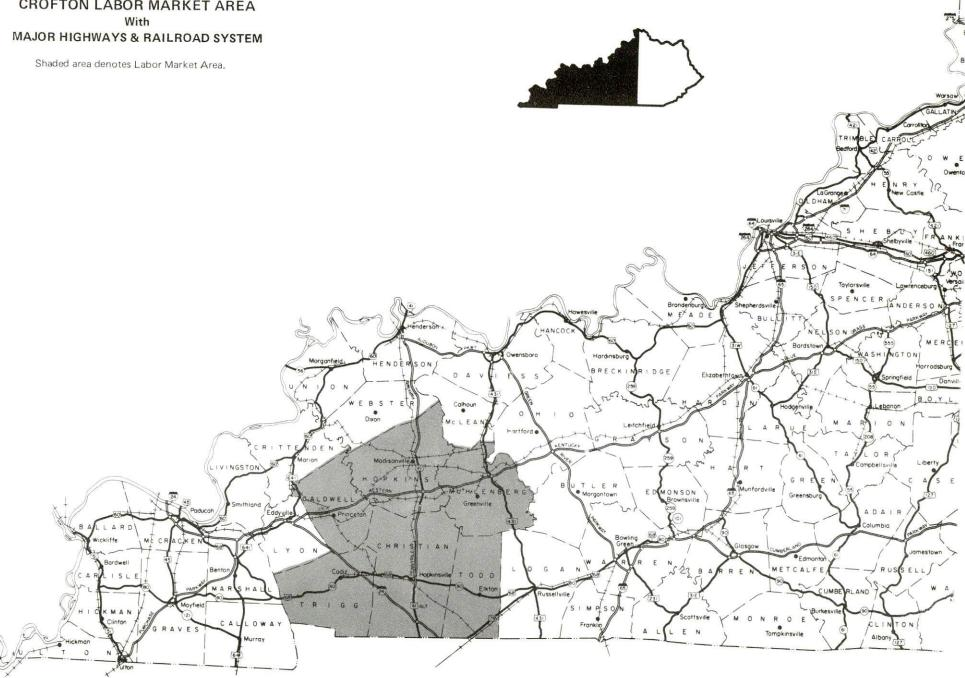
TABLE OF CONTENTS

Chapter	Page
INDUSTRIAL SITES	i
CROFTON, KENTUCKY - A RESOURCE PROFILE	1
THE LABOR MARKET AREA	3
Population Labor Force Characteristics of Residents, 1983 Selected Components of Nonagricultural Employment,	3
by Place of Work, 1983	4
Their Products and EmploymentLabor Organizations in Manufacturing Firms	4 4
Industrial Services Estimated Male Labor Supply Estimated Female Labor Supply	5 6 7
Average Weekly Wages By Industry, by Place of Work, 1983 Per Capita Personal Income	8 10
TRANSPORTATION	11
Rail Highways Truck Service Air Bus Taxi Rental Services	11 11 12 13 13
POWER AND FUEL	15
Electricity Natural Gas Other Fuels	16
WATER AND SEWERAGE	18
Public Water Supply	. 18
CLIMATE	. 20

Chapter	Page
LOCAL GOVERNMENT	21
City County Assessed Value of Property, 1983. Property Taxes Combined State and Local Rates Per \$100 Valuation, 1983. Utilities Gross Receipts Tax for Schools Planning and Zoning Safety. Police Fire Rescue Service	21 21 21 21 22 22 22 23 23 23 23
Refuse Collection and Disposal	23
EDUCATION	24
Public Schools Nonpublic Schools Area Colleges and Universities Vocational Schools	24 24 25 26
HEALTH	28
Hospitals Ambulance Service Public Health OTHER LOCAL FACILITIES	28 28 29
Communications Library Services Religious Institutions Financial Institutions Hotels and Motels Clubs and Organizations	30 30 31 31 31 31
RECREATION	32
COMMUNITY IMPROVEMENTS	



CROFTON LABOR MARKET AREA With



CROFTON, KENTUCKY - A RESOURCE PROFILE

Crofton, a small community in northern Christian County, is located in southwestern Kentucky. Crofton, with a 1980 population of 823, is located 84 miles northwest of Nashville, Tennessee; 157 miles southwest of Louisville, Kentucky; and 236 miles southeast of St. Louis, Missouri.

Christian County, with a land area of 722 square miles, is Kentucky's second largest county. Located within Kentucky's Pennyroyal Region, Christian County is bordered on the south by the Kentucky-Tennessee state line and to the north is the Western Coal Field Region. In 1980, Christian County had a population of 66,878.

The Economic Framework

The total number of Christian County residents employed in 1983 averaged 21,440, with nonagricultural jobs accounting for 20,095 jobs. Manufacturing employers in the county reported 3,480 workers; wholesale and retail trade 4,070; services 2,830; and state and local government 2,430. Manufacturing products in Crofton are pallets and custom wood products.

Per capita personal income in Christian County in 1982 was \$8,644. Between 1978 and 1982 per capita income increased by 47 percent.

The Crofton labor market area includes Christian County and the adjoining Kentucky counties of Caldwell, Hopkins, Muhlenberg, Todd and Trigg, plus Montgomery and Stewart Counties in Tennessee. The total number of residents in the Kentucky portion of the labor market area employed in 1983 averaged 67,350 with nonagricultural jobs accounting for 63,480 workers. Manufacturing employers in this area reported 8,990 workers; wholesale and retail trade 10,180; services, 8,190; and state and local government 6,570.

Resources for Growth

- 1. Labor Supply There is a current labor supply of 11,750 men and 14,190 women available for industrial jobs in the labor market area. In addition, from 1984 through 1988, 10,770 young men and 10,060 young women in the area will become 18 years of age and potentially available for industrial jobs.
- 2. Transportation Main line rail service is provided to Crofton by the Seaboard System Railroad. Major highways serving Crofton are U.S. Highway 41, a "AAA" rated trucking highway, and the Pennyrile Parkway, a multilane toll road. The Western Kentucky Parkway, a multilane toll road, is located only 12 miles north of Crofton via the Pennyrile Parkway. Eight common carriers have authority to serve Crofton. The Hopkinsville-Christian County Airport, located 14 miles south, has one runway 5,000 feet in length. Commuter air service is available 31 miles south at Outlaw Field, near Clarksville, Tennessee. The nearest scheduled commercial airline service is available at Nashville Metropolitan Airport, 90 miles southeast.

- 3. Power and Fuel Crofton is provided electric power by the Pennyrile Rural Electric Cooperative Corporation, which is supplied by Tennessee Valley Authority. Christian County is provided electric power by the Pennyrile Rural Electric Cooperative Corporation, which is supplied by Tennessee Valley Authority; the Kentucky Utilities Company, an electric generation and transmission company; and the Hopkinsville Electric Plant Board, which is supplied by the Tennessee Valley Authority. Natural gas service is provided by the Western Kentucky Gas Company, which is supplied by Texas Gas Resources Corporation. There are two distributors of propane and eight distributors of distillate fuel oil serving Crofton.
- 4. Education The Christian County School System is accredited by the Southern Association of Colleges and Schools and serves 9,220 primary and secondary students. In addition, there are four nonpublic schools in Hopkinsville, 13 miles south of Crofton.

There are five universities and three community colleges located within 70 miles of Crofton.

The Madisonville State Vocational-Technical School in Madisonville, 21 miles north, offers training in 20 courses. The Christian County Area Vocational Education Center offers training in 13 courses.

THE LABOR MARKET AREA

The Crofton Labor Market Area includes Christian County and the adjoining Kentucky counties of Caldwell, Hopkins, Muhlenberg, Todd and Trigg. The southern boundary of Christian County is formed by the Tennessee state line. The Crofton Labor Market Area also includes the two adjoining Tennessee counties of Montgomery and Stewart.

POPULATION

POPULATION				
Area	1980	1970	Percent Nonwhite	
Crofton Labor Market Area Christian County Caldwell County	823 180,021 66,878 13,473	631 154,550 56,224 13,179	18.5 N/A 28.9 6.4	
Hopkins County	46,174	38,167	7.2	

27,537 10,823

8,620

5.3

12.4

12.7

Note: The 1980 counts of population by race are provisional.

32,238

11,874

9,384

Muhlenberg County

Todd County

Trigg County

Sources: U.S. Department of Commerce, Bureau of the Census, 1980 Census of Population and Housing, March 1981; 1980 Census of Population, Number of Inhabitants. Population Research Unit, Urban Studies Center, University of Louisville, Kentucky Demographics: The 1980 Census of Kentucky, Characteristics of Population, Households, Housing, January 1982.

LABOR FORCE CHARACTERISTICS OF RESIDENTS, 1983

	Christian County	Labor Market Area*
Civilian Labor Force	23,440	76,412
Employment	21,441	67,351
Agricultural Nonagricultural	1,346 20,095	3,867 63,484
Unemployment	1,999	9,061
Rate of Unemployment (%)	8.5	11.9

^{*} Christian County and the five adjoining Kentucky counties.

Source: Kentucky Cabinet for Human Resources, Kentucky Labor Force Estimates, Annual Averages, 1983.

SELECTED COMPONENTS OF NONAGRICULTURAL EMPLOYMENT, BY PLACE OF WORK, 1983

	Christian County	Labor Market Area*
All Industries (total)	14,791	43,032
Manufacturing	3,479	8,991
Wholesale & Retail Trade	4,068	10,181
Services	2,826	8,189
State/Local Government	2,434	6,570
Contract Construction	518	1,349
Mining & Quarrying	82	3,786

^{*} Christian County and the five adjoining Kentucky counties.

Note: Excludes domestic workers, railway workers, certain nonprofit corporations, majority of federal government workers, and self-employed workers.

Source: Kentucky Cabinet for Human Resources, Average Monthly Workers
Covered by Kentucky Unemployment Insurance Law, 1983.

CROFTON MANUFACTURING FIRMS, THEIR PRODUCTS AND EMPLOYMENT

F: /F			mployme	nt
Firm (Establishment date)	Product	Total	Male	Female
Pennyrile Pallet Company (1983) Yoder Wood Products	Wood pallets	8		
(1982)	Custom wood furniture	1	1	0

Sources: Kentucky Department of Economic Development, <u>Directory of Manufacturers</u>; Division of Research and Planning.

LABOR ORGANIZATIONS IN MANUFACTURING FIRMS

There are no unions representing manufacturing workers in Crofton at the present time.

INDUSTRIAL SERVICES

Types of Services	Location	Mileage from Crofton
Types of Services	<u> Location</u>	Orotton
Custom Plastics Producers	Providence, Kentucky	42
	Livermore, Kentucky	48
	Kuttawa, Kentucky	55
	Henderson, Kentucky	58
Electric Motor Repair	Hopkinsville, Kentucky	13
	Madisonville, Kentucky	21
Grinding, Precision & Tool	Evansville, Indiana	68
2121121100	Nashville, Tennessee	84
	Paducah, Kentucky	87
Heat Treating Facilities	Evansville, Indiana	68
	Nashville, Tennessee	84
	Paducah, Kentucky	87
Industrial Equipment & Supplies	Greenville, Kentucky	28
Industrial Gases	Henderson, Kentucky	58
	Bowling Green, Kentucky	66
	Evansville, Indiana	68
Industrial Waste Removal	Dawson Springs, Kentucky	28
	Russellville, Kentucky	37
Machine Shops, Tool & Die	Hopkinsville, Kentucky	13
Metal Finishers	Hartford, Kentucky	56
	Evansville, Indiana	68
Metal Service Centers	Greenville, Kentucky	28
metal cervice conterv	Russellville, Kentucky	37
Millwrights	Hopkinsville, Kentucky	13

Sources: Kentucky Department of Economic Development, <u>Kentucky Directory of Selected Industrial Services</u>, 1983; Division of Research and Planning.

ESTIMATED MALE LABOR SUPPLY CROFTON LABOR MARKET AREA

Current Future					Future
Area	Total	Unemployed	Under- employed	Not in Labor Force	Becoming 18 years of age 1984 thru 1988
Labor Marke	t				
Area*	11,752				10,769
Christian	3,175	1,034	1,767	374	2,524
Caldwell	856	494	186	176	537
Hopkins	1,754	1,211	543	0	1,965
Muhlenberg	1,603	1,209	394	0	1,346
Todd	1,041	252	223	566	545
Trigg	492	322	170	0	429
Montgomery					
(Tenn.) Stewart	2,263	N/A	N/A	N/A	3,068
(Tenn.)	568	N/A	N/A	N/A	355

^{*} Additional workers may be drawn from other nearby counties.

Note: Unemployed - persons unemployed and actively seeking work; Underemployed - persons employed but working only 14 to 26 weeks per year; Not in Labor Force - represents the number of persons who would enter the labor force if suitable employment were available (based on the assumption that persons in Kentucky would like to participate in the labor force in the same proportion that they do nationally).

Sources: Kentucky Cabinet for Human Resources, Kentucky Labor Supply Estimates by Area Development District and County, 1982. Tennessee Department of Economic and Community Development, Tennessee Available Labor, 1982. Kentucky Department of Economic Development, Future Labor

Supply Becoming 18 Years of Age, 1984 thru 1988.

ESTIMATED FEMALE LABOR SUPPLY CROFTON LABOR MARKET AREA

Current Future					
	.		Under-	Not in	Becoming 18 years of age 1984 thru 1988
Area	Total	Unemployed	employed	Labor Force	age 1764 till 1766
Labor Marke	t				
Area*	14,191				10,060
Christian	2,675	1,202	1,099	374	2,391
Caldwell	1,230	341	311	578	483
Hopkins	3,000	764	777	1,459	1,865
Muhlenberg	2,379	572	388	1,419	1,230
Todd	1,181	271	192	718	461
Trigg	404	217	187	0	374
Montgomery			0.00	100per/ • 200	
(Tenn.)	2,974	N/A	N/A	N/A	2,923
Stewart					
(Tenn.)	348	N/A	N/A	N/A	333

^{*} Additional workers may be drawn from other nearby counties.

Note: Unemployed - persons unemployed and actively seeking work; Underemployed - persons employed but working only 14 to 26 weeks per year; Not in Labor Force - represents the number of persons who would enter the labor force if suitable employment were available (based on the assumption that persons in Kentucky would like to participate in the labor force in the same proportion that they do nationally).

Sources: Kentucky Cabinet for Human Resources, Kentucky Labor Supply Estimates by Area Development District and County, 1982. Tennessee Department of Economic and Community Development, Tennessee Available Labor, 1982. Kentucky Department of Economic Development, Future Labor

Supply Becoming 18 Years of Age, 1984 thru 1988.

AVERAGE WEEKLY WAGES BY INDUSTRY, BY PLACE OF WORK, 1983

	Christian	Caldwell	Hopkins
	County	County	County
All Industries Mining & Quarrying Contract Construction Manufacturing Transportation,	\$ 247.25	\$ 241.69	\$ 328.80
	294.14	422.50	639.57
	296.98	192.89	347.42
	300.93	288.79	381.50
Communications & Public Utilities Wholesale & Retail Trade Finance, Insurance &	305.96	333.50	374.13
	199.50	171.16	221.88
Real Estate	265.68	252.32	250.30
Services	200.07	199.86	241.32
State/Local Government	276.28	259.25	292.67
Other	175.09	208.28	186.45
	Muhlenberg	Todd	Trigg
	County	County	County
All Industries Mining & Quarrying Contract Construction Manufacturing Transportation,	\$ 370.20	\$ 217.80	\$ 238.36
	712.48	*	*
	250.78	234.89	278.07
	242.11	242.16	300.16
Communications & Public Utilities Wholesale & Retail Trade Finance, Insurance & Real Estate	425.99	337.07	337.93
	218.72	167.59	139.59
	260.94	223.07	243.88
Services	211.54	123.45	162.68
State/Local Government	272.87	215.00	230.75
Other	316.25	*	177.79

^{*} Not disclosed.

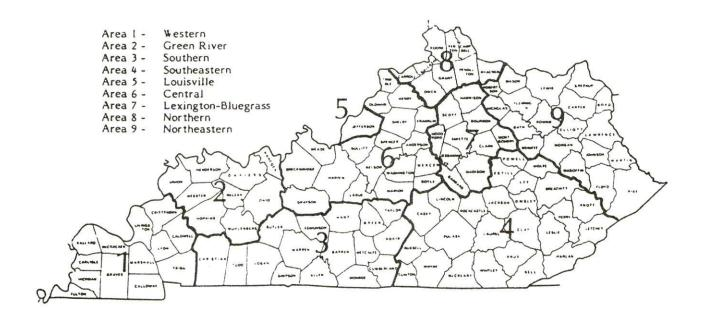
Note: Excludes domestic workers, railway workers, certain nonprofit corporations,

majority of federal government workers, and self-employed workers.

Source: Kentucky Cabinet for Human Resources, Average Weekly Wages of Workers Covered by Kentucky Unemployment Insurance Law, 1983.

Occupational wage rates for specific industries are usually not available to most government agencies, and wage data furnished to state employment agencies by individual industrial employers are protected from disclosure by federal law. The most reliable up-to-date wage information can be obtained by direct contact with local employers.

Associated Industries of Kentucky, a voluntary organization of Kentucky businesses, regularly collects occupational wage rates and fringe benefits data from participating member firms. Data are compiled for over 127 clearly defined office, production, and service occupations. Tabulations are published for nine geographical areas of Kentucky, as shown on the map below. It should be noted that the data may be weighted by the preponderance of firms in the larger cities and may be somewhat higher than the rates paid in the smaller communities. Data from these tabulations are available, upon request, from the Kentucky Department of Economic Development, Frankfort, Kentucky 40601.



Up to date occupational wage rates of the existing industries are maintained by South Kentucky Industrial Development Association, Post Office Box 726, Hopkinsville, Kentucky 42240.

PER CAPITA PERSONAL INCOME

Area	d	1978		1982	Percent Change
Christian County	\$	5,864	\$	8,644	47.4
Labor Market Area Range*	\$5,12	8 - 7,620	\$7,229	9 - 10,777	N/A
Kentucky		6,389		8,893	39.2
U. S.		7,776		11,100	42.7

^{*} Christian County and the five adjoining Kentucky counties.
Sources: U.S. Department of Commerce, Bureau of Economic Analysis, Survey of Current Business, April 1983; Commerce News, April 29, 1984. Kentucky Economic Information System, July 1984.

TRANSPORTATION

Rail

Line serving Crofton - Seaboard System Railroad

Services - Main line; eleven southbound and nine northbound through freights daily; local freight service is available Monday through Friday; switching services; team track space for 5 cars; nearest Seaboard System Railroad piggyback facilities at Evansville, Indiana, 68 miles north, Nashville Tennessee, 84 miles southeast, or Owensboro, Kentucky, 82 miles northeast

For details on routing, schedules, rates, and services, contact:

Manager of Industrial Development Seaboard System Railroad P.O. Box 32290 Louisville, Kentucky 40232 (502) 587-5228

Highways

Crofton is served directly by U.S. Highway 41, a "AAA" rated (80,000-pound gross load limit) trucking highway, and Kentucky Highways 800 and 1348. The Pennyrile Parkway, a multilane toll road, is located 1 mile east of Crofton. The Pennyrile Parkway connects with the Western Kentucky Parkway, a multilane toll road, 12 miles north of Crofton. Interstate 24, a major east-west route, is located 26 miles south of Crofton via U.S. 41 and U.S. 41A.

Truck Services

Company	Home Office
A & H Truck Line, Inc.*	Evansville, Indiana 47711
American Freight System, Inc.**	9393 W. 110th Street
Majors Transit, Inc.*	Overland Park, Kansas 66210 P.O. Box 9
	Caneyville, Kentucky 42721
The Mason and Dixon Lines, Inc.*	P.O. Box 969
McLean Trucking Company **	Kingsport, Tennessee 37662 P.O. Box 213
	Winston-Salem, North Carolina 27154
Overnite Transportation Company*	P.O. Box 1216
Renner's Express, Inc.***	Richmond, Virginia 23209 P.O. Box 882
Kermer's Express, me.	Indianapolis, Indiana 46206
Smith's Transfer Corporation*	P.O. Box 1000
	Staunton, Virginia 24401

^{*} Interstate and intrastate service.

Source: American Motor Carrier Directory, Spring 1984.

^{**} Interstate service only.

^{***} Intrastate service only.

Other Freight Services	Nearest Office or Shipping Center
Emery	Evansville, Indiana, 68 miles north
Federal Express KATO Express, Inc. (air	Clarksville, Tennessee, 38 miles south
cargo service)	Elizabethtown, Kentucky, 113 miles northeast
Purolator Courier	Evansville, Indiana, 68 miles north
United Parcel Service	Hopkinsville, Kentucky, 13 miles south

HIGHWAY MILES AND TRUCK TRANSIT TIME IN DAYS FROM CROFTON, KENTUCKY, TO SELECTED MARKET CENTERS

	Highway	Delivery Time		Highway	Delivery Time
City	Miles	TL	City	Miles	TL
Atlanta, Ga.	326	2	Los Angeles, Ca.	2,081	5
Baltimore, Md.	736	3	Louisville, Ky.	157	-
Birmingham, Ala	. 280	2	Nashville, Tenn.	84	-
Chicago, Ill.	360	3	New Orleans, La.	601	2
Cincinnati, Ohio	258	2	New York, N. Y.	898	4
Cleveland, Ohio	502	3	Pittsburgh, Pa.	538	3
Detroit, Mich.	517	2	St. Louis, Mo.	236	2
Knoxville, Tenn.	261	2	,		

Note: Mileage computations are via the best interstate or primary highways, not necessarily the most direct route of travel.

Sources: Rand McNally Road Atlas, 1979. Official Kentucky Mileage Map, 1980. Delivery time - Smith's Transfer Corporation, P.O. Box 1000, Staunton, Virginia 24401.

Air

	Local
Location: Runways: Length:	Hopkinsville-Christian County Airport 14 miles south of Crofton 1 paved 5,000 feet
Traffic Control: Lighting:	Wind sock on northwest corner, unicom Sundown to sunrise
Services:	100LL octane and jet fuel; major and minor A & P repairs; tie-down, taxi and T-hangar; charter; flight training; car rental
Navigation: Air Freight	SDF, localizer, radar
Service:	Chartered air freight services must be arranged

(Cont'd)

Nearest Scheduled Commercial Airline Service*

Evansville Dress Regional Airport

Location: 4 miles north of Evansville, Indiana;

72 miles north of Crofton

Runways:

3 paved Length:

Traffic

8.021 feet: 5.088 feet: 3,500 feet

Control: Tower

Lighting: Services: Beacon, runway Eastern, USAir, Allegheny Commuter, Britt Airways,

Comair; fuel - 100LL, jet-A; hangars, tie-downs; major A & P repairs, major Avionics repairs; flight instruction, APU, charter, oxygen, plane rental, survival equipment; taxi, car rentals, courtesy car; weather information; restaurant

Air Freight

Service: Air freight terminal

Nashville Metropolitan Airport

6 miles southeast of Nashville, Tennessee; Location:

90 miles southeast of Crofton

3 paved Runways:

8,000 feet; 7,700 feet; 4,320 feet Length:

Traffic

Control: Tower

Beacon, runway Lighting:

American, Delta, Eastern, Ozark, Pan Am, Piedmont, Services:

Republic, TWA, United, USAir, Allegheny Commuter, Comair, Florida Express, Scheduled Skyways, Sunbird, Tennessee Airways; fuel - 100LL, jet-A; tie-downs, hangars; major A & P repairs, major

Avionics repairs; APU, charter, flight instruction, oxygen, plane rental, survival equipment, U. S. Customs; taxi, limousine, car rental, courtesy car, public transit;

weather information; restaurant, snack bar

Air Freight

Air freight terminal Service:

Bus - Greyhound Bus Lines provides service in Hopkinsville, 13 miles south

Taxi - Taxi service is available in Hopkinsville, 13 miles south

Rental Services - Car, truck and trailer rentals are available in Hopkinsville, 13 miles south

^{*} Commuter air carrier service is provided by Allegheny Commuter at Outlaw Field which is located 7 miles northwest of Clarksville, Tennessee; 31 miles south of Crofton.

Water

The nearest navigable waterway is Lake Barkley. Lake Barkley, part of the inland waterway system, is formed by the Cumberland River and a nine-foot navigation channel is maintained. The Ohio, Tennessee and Cumberland Rivers are all part of the inland waterway system and are interconnected at or near the northwestern portion of Lake Barkley.

The Port of Lyon County operates a public port facility on Lake Barkley which is located 54 miles west of Crofton. The Port consists of a 32-acre public port which includes loading facilities for grain, coal and limestone; a public dock with crane service; and outside storage areas. Planned facilities include a public warehouse; establishment of a Foreign Trade Zone; and the addition of rail service.

POWER AND FUEL

Electricity

Company serving Crofton and a major portion of Christian County - Pennyrile
Rural Electric Cooperative Corporation
Source of power - Tennessee Valley Authority
Total generating capacity - 31,109,160 KW
For industrial rates contact:

South Kentucky Industrial Development Association, Inc. P.O. Box 726 Hopkinsville, Kentucky 42240 (502) 885-5392

and/or

Pennyrile RECC 2000 Harrison Street P.O. Box 551 Hopkinsville, Kentucky 42240 (502) 886-2555

Company serving a portion of northern Christian County - Kentucky Utilities
Company
Source of power - Kentucky Utilities Company
Total generating capacity - 3,164,000 KW*
For industrial rates contact:

Industrial Development Department Kentucky Utilities Company One Quality Street Lexington, Kentucky 40507 (606) 255-1461

^{*} Kentucky Utilities Company's total generating capacity will be increased when a new 650,000 KW generation plant is completed in Hancock County in 1993.

Company serving a small portion of Christian County - Hopkinsville Electric
Plant Board
Source of power - Tennessee Valley Authority
Total generating capacity - 31,109,160 KW
For industrial rates contact:

South Kentucky Industrial Development Association, Inc. P.O. Box 726 Hopkinsville, Kentucky 42240 (502) 885-5392

and/or

Hopkinsville Electric Plant Board 101 North Main Street P.O. Box 544 Hopkinsville, Kentucky 42240 (502) 887-4200

Natural Gas

Company serving Crofton - Western Kentucky Gas Company
Source of supply - Texas Gas Resources Corporation
Size of transmission mains - 10-inch (supplier); 2-inch (distributor)
Distribution mains - 1½ to 2 inches
Distribution pressure - 10 to 20 psi
Btu content - 1,000 per cubic foot
Specific gravity - .60
For rates and supplies contact:

Western Kentucky Gas Company Director of Industrial Customer Relations 311 West 7th Street P.O. Box 866 Owensboro, Kentucky 42302 (502) 685-8000

Other Fuels

Propane (Christian County)

Pargas of Hopkinsville*
Fort Campbell Boulevard
Hopkinsville, Kentucky 42240

Southern States Hopkinsville Petroleum Cooperative* 520 Wooldridge Road Hopkinsville, Kentucky 42240

Fuel oils (Christian County)

Distillate fuel oil -

Ashland Petroleum Company* West 15th Street Hopkinsville, Kentucky 42240

Chevron USA, Inc.*
118 South Clay Street
Hopkinsville, Kentucky 42240

Home Oil and Gas Company* (Conoco jobber) Nashville Road Hopkinsville, Kentucky 42240

Hopkinsville Oil Company* (Phillips 66 jobber) 708 North Main Street Hopkinsville, Kentucky 42240 J. B. Hyde Distributing Company* (Gulf jobber) 700 West 15th Street Hopkinsville, Kentucky 42240

Key Oil Company*
206 East 25th Street
Hopkinsville, Kentucky 42240

Monarch Oil Company*
(Shell Oil jobber)
2500 South Virginia Street
Hopkinsville, Kentucky 42240

Southern States Hopkinsville Petroleum Cooperative* 520 Wooldridge Road Hopkinsville, Kentucky 42240

Residual fuel oil - Arrangements must be made with the refinery.

Low sulphur content coal - Available in Kentucky.

^{*} Bulk plant.

WATER AND SEWERAGE

Public Water Supply

Company serving Crofton - Crofton Water and Sewer System

P.O. Box 243

Crofton, Kentucky 42217

(502) 424-5111

Source - Reservoir

Treatment plant capacity - 324,000 gallons per day

Average daily consumption - 90,000 gallons

Peak daily consumption - 175,000 gallons

Type treatment - Filtration, coagulation, and chlorination

Storage capacity - 150,000 gallons

Size lines - 3, 6, and 8 inches

MONTHLY WATER RATES

First	2,000	gallons	\$ 8.00	(Minimum)
Next	1,000	gallons	1.75	per M gallons
Next	3,000	gallons	1.50	per M gallons
Next	9,000	gallons	1.25	per M gallons
All over	15,000	gallons	1.00	per M gallons

Tap-on charge:

Inside City	Outside City
\$150	\$200

Raw Water

Surface water sources - Little River, Sinking Fork and Tradewater River
Average discharge - Little River near Cadiz, Kentucky - 345 cfs (42 years,
USGS)

Expected ground water yield - Varies throughout the county from a high of 200-500 gpm to a low of 5 gpm or less. Along the Little River the yield is 50 to 200 gpm. The majority of the county falls in the 5 to 50 gpm range.

Sewerage

Company serving Crofton - Crofton Water and Sewer System

P.O. Box 243

Crofton, Kentucky 42217

(502) 424-5111

Design capacity - 100,000 gallons per day Average daily flow - 60,000 gallons Type of treatment - Secondary Treatment process - Aeration Treated effluent discharged into - Snorton Branch

Size of sanitary mains - 6, 8, and 10 inches

Monthly rates -

First

1,500 gallons

\$ 8.55 (Minimum) 1.80 per M gallons

All over 1,500 gallons

Tap-on charge:

Inside City

Outside City

\$150

\$200

CLIMATE

		Christian County
Temperature		
Average an Record hig Record low Normal he (Heating negative	nonual 1983 Shest, July 1952 (44-year record) Evest, January 1963 (44-year record) Eating degree days (30-year record) Edgree day totals are the sums of Edgrartures of average daily Estures from 65 degrees F.)	59.20 degrees 59.20 degrees 107.00 degrees -15.00 degrees 3,756
Precipitation	<u>1</u>	
Mean annu Total prec Mean num (42-year	0-year record) all snowfall (42-year record) cipitation 1983 ber days precipitation (.01 inch or more) r record) ber days thunderstorms (42-year record)	48.49 inches 11.20 inches 51.72 inches 119 54
Prevailing W	<u>'inds</u> (22-year record)	South
Relative Hur	midity (18-year record)	
	79 percent 84 percent 58 percent	

Noon 6 p.m.

61 percent

Source: U.S. Department of Commerce, Environmental Science Services Administration, Climatological Data, 1983. Station of record: Nashville, Tennessee.

LOCAL GOVERNMENT

City

Structure - Mayor - 4-year term; 6 council members - 2-year terms

Budget 1983-84 - General Fund \$ 54,740

Water and Sewer Fund 125,000

Fees and licenses - Business license fees range from \$25 to \$65

County

Structure - County Judge/Executive - 4-year term; 8 magistrates - 4-year terms Budget 1983-84 - General Fund \$1,408,598; Road Fund \$661,855

Assessed Value of Property, 1983*

Classes of Property	Crofton	Christian County
Real Estate	\$ 2,942,261	\$488,998,822
Tangibles	841,596	143,594,619

Property Taxes

All property in Kentucky is assessed at 100 percent of fair cash value.

Land and buildings are taxed by the state and may be taxed by local jurisdictions. The state rate is \$0.221 per \$100 of assessed valuation.

Manufacturing machinery, raw materials inventories, pollution control equipment, and goods in the process of manufacture are not subject to local taxation. The state rate is \$0.15 per \$100.

Other tangible personal property owned by manufacturers (automobiles, trucks, finished goods, office furniture, office equipment) is taxed by the state at \$0.45 per \$100 and may be taxed by local jurisdictions.

Intangible personal property located in Kentucky (money in hand, shares of stock, notes, bonds, accounts receivable, and other credits) is taxed by the state at \$0.25 per \$100, and is not subject to local taxation.

Property stored in public warehouses in a transit status is not subject to local taxation. The state rate is only \$0.015 per \$100.

Private leaseholds in industrial facilities owned by cities or counties and financed by industrial revenue bonds are subject to a state tax of \$0.015 per \$100 of value (essentially the lessee's equity, adjusted for appreciation or depreciation). Local taxation is not permitted.

^{*} Excludes Homestead Exemptions.

Combined State and Local Rates Per \$100 Valuation, 1983* (100% assessment)

		Site Inside City of Crofton	Site Inside Unincorporated Christian County
1. 2.	Land and buildings Mfg. machinery, raw materials, goods in process, pollution	\$0.7520	\$0.4520
3.	control equipment Finished goods, office	0.1500	0.1500
4.	equipment, vehicles, other tangibles Intangibles (accounts	1.0122	0.7122
5.	receivable, notes, bonds, etc.) Property stored in	0.2500	0.2500
	public warehouses in a transit status	0.0150	0.0150
6.	Leaseholds in industrial revenue bond financed plants	0.0150	0.0150

Utilities Gross Receipts Tax for Schools

A 3 percent tax is levied on utilities receipts for schools in Christian County. Tax is paid by all consumers of utilities as an add-on to the utilities bills. Exempted are receipts from utilities services that are resold and the receipts from the sale of energy or energy producing fuels that exceed 3 percent of the cost of production in manufacturing, processing, mining or refining.

Planning and Zoning

Joint agency - Hopkinsville-Christian County Planning Commission**
Zoning enforced - Within the city of Hopkinsville only
Subdivision regulations enforced - Within the city of Hopkinsville only
Local codes enforced - Building and housing within the city of Hopkinsville only
Mandatory state codes enforced - Kentucky Plumbing Code, National Electric
Code, Kentucky Boiler Regulations and Standards, Kentucky Building Code
(modeled after BOCA code)

* Kentucky Department of Economic Development.

^{**} The participating cities are Crofton, Hopkinsville, Pembroke, Oak Grove, and LaFayette.

Safety

Police	Crofton	Christian County Sheriff Police
Total staff Radio-patrol cars	1	15 4 9 2
Fire		
Insurance Services Office, Public Protection Classification Volunteers	7* 20	*

Rescue Service

Christian County Rescue Team Number of volunteers - 32

Equipment - Two generators, two boats, lake dragging equipment, eight privately-owned boats available for use, 30 radio-equipped cars (citizen band), a ton truck used as first run vehicle, a field kitchen, two oxygen units, other heavy duty rescue equipment, "Jaws of Life", and miscellaneous rescue equipment

Personnel training - All persons are trained in standard First Aid and some have advanced Red Cross training and cardiopulmonary resuscitation. Eleven men are emergency medical technicians, and a professional scuba diver is available.

Refuse Collection and Disposal

Residents of Crofton and Christian County may deposit refuse at collection points maintained throughout the county. Pickup service is provided at these points three days per week with disposal at the sanitary landfill. Refuse collection and disposal for business and industry must be arranged through a private contractor.

^{*} Crofton (outside protected area) has an insurance rating of 9 within five road miles of a fire station.

^{**} Christian County (including the cities of Hopkinsville, LaFayette, Oak Grove and Pembroke) is served by 12 volunteer fire departments and one full-time municipal fire department. The insurance class ranges from 5 to 10.

EDUCATION

Public Schools

Christian	County
-----------	--------

Total Enrollment (Spring 1984) Elementary Junior High High School	9,221 5,002* 1,621 2,598
Student-Teacher Ratio Elementary Junior High High School	20-1 20-1 22-1 20-1
Accreditation	Southern Association of Colleges and Schools
Percent High School Graduates to College (1983)	45.3
Expenditures Per Pupil (1982-83)	\$ 1,569.26
Bonded Indebtedness (June 30, 1983)	\$7,670,000

Nonpublic Schools

There are four nonpublic schools located in Hopkinsville, 13 miles south of Crofton.

^{*} Includes kindergarten.

Area Colleges and Universities

Name	Location (Miles distant)	Enrollment (Fall, 1983)	Highest Degree Conferred
Hopkinsville Community College	Hopkinsville,		
Madisonville	Kentucky (13)	1,284	Associate
Community College Austin Peay State	Madisonville, Kentucky (21)	1,409	Associate
University	Clarksville, Tennessee (38)	5,493	Academic &
Henderson Community College	Henderson, Kentucky		Professional
Murray State	(58)	1,092	Associate
University	Murray, Kentucky (59)	7,591	Masters,
Western Kentucky University	Bowling Green,		Specialist*
	Kentucky (66)	12,666	Masters, Specialist**
Indiana State University,			Specialist
Evansville Campus	Evansville, Indiana (68)	3,806	Baccalaureate
University of Evansville	Evansville, Indiana		
	(68)	4,499	Masters

* Joint doctoral degree programs are offered in cooperation with the University of Kentucky, Lexington. The degrees are issued by the University of Kentucky.

^{**} Joint doctoral degree programs are offered in cooperation with the University of Kentucky, Lexington, and cooperative doctoral degree programs are offered with the University of Louisville. The degrees are issued by the University of Kentucky or the University of Louisville.

Vocational Schools

Both the state vocational-technical schools and the area vocational education centers are operated by the Kentucky Department of Education. The state vocational-technical schools enroll persons full time who are at least 16 years of age and not in school. These students attend classes for six hours each day. The area vocational education centers are designed to accommodate high school students who are at least 15 years of age. These students attend vocational school for three hours each day. The state vocational-technical schools and the area education centers offer evening courses to enable working adults to upgrade current job skills.

Nearest State School

Madisonville State Vocational-Technical School

Location Miles Distant Curriculum Madisonville

Madisonville

) 1

Health and Personal Services Occupations

Bimedical Equipment Technician

Licensed Practical Nursing

Medical Laboratory Technician - C

Medical Secetary/Medical Office Clerk

Health Services

Radiologic Technology

Respiratory Therapy

Surgical Techologist

Industrial Education

Auto Body Repair

Auto Mechanics

Carpentry

Diesel Mechanics

Drafting (with CAD/CAM)

Electronics

Industrial Electricity

Machine Shop

Mine Equipment Operator

Mine Maintenance Technology

Tool and Die

Welding

Learning Resource Center

(Cont'd)

Nearest Area Education Center

Location Miles Distant Curriculum Christian County Area Vocational Education Center Hopkinsville

13

Agriculture Adult Farmer

Young Adult Farmer

Clerical

Clerical Cluster Industrial Education Auto Body Repair Auto Mechanics Basic Home Repair

Carpentry/Building Trades

Electricity

Heating and Air Conditioning

Industrial Mechanics

Machine Shop

Masonry Welding

Arrangements can be made to provide training in the specific production skills required by an industrial plant. Instruction may be conducted either in the vocational school or in the industrial plant, depending upon the desired arrangement and the availability of special equipment.

HEALTH

Hospitals

General Hospital	Location	<u>Beds</u>
Jeannie Stuart Medical Center	Hopkinsville, Kentucky, 13 miles south	216
Regional Medical Center of Hopkins County	Madisonville, Kentucky, 21 miles north	401

Jeannie Stuart Medical Center

General hospital facilities - 9 operating rooms, 10 emergency rooms (with 24-hour physician coverage), critical care unit, OB section, pediatrics, X-ray, C.A.T. Scan, radioisotope, laboratory, pathology, physical therapy, respiratory therapy, recovery room, renal dialysis unit, cobalt treatment unit, blood bank, pharmacy, associate degree nursing program with Hopkinsville Community College, laboratory technological school, licensed practical nursing program with Madisonville Community College

Medical staff - 63 physicians, 124 registered nurses, 64 licensed practical nurses and 41 aides

Regional Medical Center of Hopkins County

General hospital facilities - Emergency department (includes cardiac room and two trauma rooms); 12 operating rooms; intensive care and coronary care units; physical and respiratory therapy; pharmacy; laboratory; radiology department (includes nuclear medicine and ultrasound); obstetrics; C.A.T. Scan; nursery; pediatric intensive care unit; gastrointestinal laboratory/endoscopy; electrocardiography; electroencephalography; electromyography; dietary department

Medical staff - 122 physicians, 214 registered nurses, 134 licensed practical nurses, and 95 aides

Ambulance Service

Name - Hopkinsville-Christian County Emergency Ambulance Service*
Staff - 15 full-time medical technicians and approximately 24 volunteers
Service - 24-hour, county-wide
Equipment - Five fully equipped ambulances (two in Hopkinsville, one in Crofton, one in Oak Grove, plus one back-up ambulance)

^{*} Ambulance stations are located in Hopkinsville, Crofton and Oak Grove.

Public Health

Facility - East Pennyrile District Health Department (Christian County Health Department)

Staff - 2 administrators, physician (part-time), 15 registered nurses, 3 licensed practical nurses, 3 health environmentalists, 3 community health workers, health educator, medical records administrator, and 13 clerks

OTHER LOCAL FACILITIES

Communications

Telephone -Services - South Central Bell Telephone Company

Standard

Telegraph -Services - Western Union

Toll-free number, 1-800-325-5100

Postal -

U.S. Post Office

Class -Mail received -Mail dispatched - Third
Once daily
Once daily

Newspapers -

Papers

received from -

Hopkinsville and Louisville, Kentucky;

Evansville Indiana

Radio -

Stations

received from -

Hopkinsville, Madisonville, Russellville, and Louisville, Kentucky; Nashville,

Tennessee

Television -

Cable service

Reception from -

Madisonville, Paducah, and Bowling Green, Kentucky; Evansville, Indiana; Nashville, Tennessee; Atlanta, Georgia; Chicago,

Illinois

Kentucky Educational

Television -

Madisonville, Kentucky, Transmitter -

Channel 35

Library Services

Public library - Hopkinsville-Christian County Public Library

Size collection - Approximately 70,000 volumes

Circulation, 1982-83 - 121,000

Services - Student services (assistance with research projects), bookmobile, children's department, story hour, talking books, microfilm, records, community room, newspapers, magazines, films, filmstrips, slides, tape recordings, book reviews, film on children and reading (shown to Parent/Teacher Associations, etc.)

College library - Hopkinsville Community College Library (open to public)

Size collection - Approximately 40,000 volumes

Special collections - Kentucky Collection, Government Documents, Law Books Services - 17 newspapers; 160 periodicals; 9,000 records, cassettes, filmstrips, video tapes, reel-to-reel tapes, audiovisual equipment, microfilm of census records, copying machine

Religious Institutions

Number of churches - 9

Denominations - Assembly of God

Baptist Christian Church of God Methodist Pentecostal

Nearest Synagogues - Evansville, Indiana, 68 miles north

Congregations - Adath Israel (Reform)

Financial Institutions

Banks	Assets	Deposits	StatementDate
Pennyrile Citizens Bank and Trust Company	\$ 26,965,787.00	\$ 22,217,616.30	12/31/83

Hotels and Motels

Total number - 1 Total rooms - 10

Clubs and Organizations

Crofton Community Black Action Club Crofton Community Women's Club 4-H Homemakers Karate Club Lions Club North Christian Boosters Club North Christian Industrial Foundation Parents/Teachers Organization Sportsman Club Youth Organizations

RECREATION

Local

Crofton offers a variety of recreational opportunities. The North Christian Lions Community Park offers a shelter, playground area, and a baseball/softball field.

Several events held in Crofton each year include a 4th of July Homecoming, PTO Fall Festival and a Freedom Day.

Hopkinsville, located 13 miles south of Crofton, offers a variety of recreational facilities. Points of interest include the Pennyroyal Museum, the Pennyrile Players, the Hopkinsville Art Guild, and many other attractions.

The Western Kentucky State Fair is held at the Christian County Fairgrounds each summer. A horse show, horse races, tractor pulls, and performances by famous entertainers are featured. The fair is the largest in western Kentucky.

Area (Within 60 miles)

Jefferson Davis Monument State Shrine is located 24 miles southeast of Crofton at Fairview. The shrine is at the site of the birthplace of Jefferson Davis, a former U.S. Senator, Secretary of War, and the only president of the Confederate States of America. The park contains a 351-foot obelisk with an elevator to the top for viewing, a museum, a gift shop, and a playground with picnic tables.

Pennyrile Forest State Resort Park near Dawson Springs is located 33 miles northwest of Crofton. The 24-room lodge and cottages nestled within the trees provide excellent accommodations. Other facilities and activities include a dining room, a gift shop, rental rowboats and pedal boats, a 9-hole golf course, hiking trails, horseback riding, picnicking, playgrounds, shuffleboard, swimming at the lodge pool and off a sand beach, and two tennis courts. Lake Beshear, only four miles from the lodge, sports good fishing.

Lake Malone State Park, located in southern Muhlenberg County, 39 miles east of Crofton, offers camping facilities, swimming, fishing, and boating on a 788-acre lake. Playground facilities and picnic shelters are located in a beautiful scenic cliff area. Located across from the entrance to the park is an inn featuring luxury rooms, a restaurant, a swimming lake, a beach, boating, fishing, tennis, and nature trails.

Lake Barkley State Resort Park, 40 miles southwest of Crofton near Cadiz, is located on an embayment of Lake Barkley. The magnificent lodge includes 120 rooms, four suites, nine cottages, a dining room, a coffee shop, a gift shop, two meeting rooms, and a recreation room. An activities center with a capacity for 400 and an 80-site campground are located near the lodge. A lodge pool, a beach and a bathhouse, an 18-hole golf course, tennis courts, a riding stable, a trapshooting range, a basketball court, hiking trails, playgrounds, and a picnic area comprise the recreational facilities. The marina near the lodge has everything for the "boat lover": covered and open slips, launching ramp, and rentals for fishing boats, skiing boats, and pleasure ride pontoons.

The Land Between the Lakes, located on a 170,000-acre wooded peninsula, is an outdoor recreational and conservational education center. Camping, swimming, fishing, boating, hiking, a buffalo herd on a 250-acre range, an Environmental Education Center for school study groups, an educational farm and a central station with films and displays are among the attractions. Kentucky Lake and Lake Barkley are among the top fishing and water sport recreation areas in the southeastern United States. The Land Between the Lakes area is approximately 50 miles southwest of Crofton.

Charm and serenity exemplify Kenlake State Resort Park which is located on Kentucky Lake, 59 miles southwest of Crofton. The park offers hotel and cottage accommodations and an efficient camping site. Other facilities include a 9-hole golf course, pool and lake swimming, horseback riding, hiking trails, fishing, boating, picnicking, planned recreation, and one of the finest tennis complexes in the area.

Just north of Henderson, 60 miles north of Crofton, is the John James Audubon State Park, a 692-acre park where the famed naturalist gathered material for his painting, "The Birds of America." Many paintings by Audubon and his sons, and 126 first-edition prints of his paintings are on display at the Audubon Memorial and Nature Museum which is the focal point of the park. Other park features include the Audubon woods, a bird sanctuary, and a 12-acre nature preserve lake. The park has cottages and camping sites. Recreational facilities include a 28-acre recreational lake, a beach and a bathhouse, rental rowboats and pedal boats, a dock, a 9-hole golf course, hiking trails, picnic shelters, and playgrounds. Organized recreation programs are offered during the summer.

Kentucky Dam Village State Resort Park, located 69 miles west of Crofton near Gilbertsville, is one of the largest and most popular vacation resorts in Kentucky. A modern lodge with 72 rooms, six different cottage types, and a 225-site campground make up the accommodations. There is also a dining room overlooking Kentucky Lake, a coffee shop, a snack bar, two gift shops, a meeting room, an activities center, and a recreation room. Recreational activities to choose from include boating and fishing at the largest docking facility in the Kentucky parks system, golf at the 18-hole Village Green Course, fishing, hiking, horseback riding, picnicking, swimming at the lodge pool or off the sand beach, and tennis.

COMMUNITY IMPROVEMENTS

Recent

Several businesses have recently located in Crofton. They include a ceramic shop, an arts and crafts shop, a pallet company, a television shop, a car wash and a pharmacy.

The construction of a \$55,000 maintenance building at the water plant was completed in the spring of 1984.

Kentucky Commerce Cabinet
Department of Economic Development
Capital Plaza Tower
Frankfort, Kentucky 40601
(502) 564-7140